

Regional Research Network «Central Asian Water»

Water use efficiency as subject to irrigation management on the field scale:

a case study from Fergana Valley

K. Schneider¹, Y. Dernedde^{2,3}, M. Starke^{2,3}, A. Klipstein⁴, G. Stulina⁵, H-G Frede^{2,3}

¹alpS Center for Climate Change Adaptation Technologies, Innsbruck, Austria Email: schneider@alps-gmbh.com

² Institue of Landscape Ecology and Resources Management, Justus-Liebig-University Giessen, Germany

³Center for international Development and Environmental Research, Justus-Liebig-University Giessen

⁴Institute of Geography, Johann-Wolfgang-Goethe-University Frankfurt

⁵ Scientific Information Center of Interstate Coordination Water Commission (SIC-ICWC), Tashkent, Uzbekistan







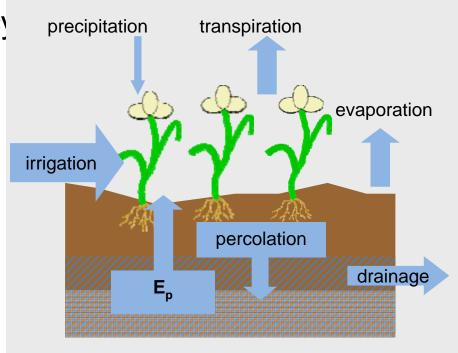






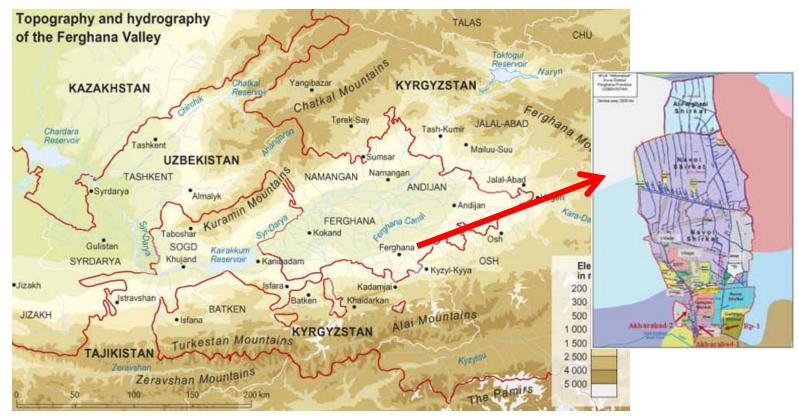
Background & Scope

- Agricultural production in Central Asia relies on irrgation
- Need for improvement of water use efficiency
- > assessment of current water management and its effect on
 - water resources
 - water use efficiency





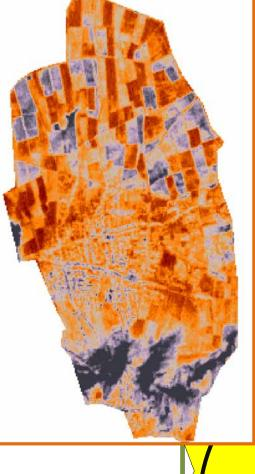
Study Area



Topographic and hydrographic map of Fergana Valley (top) (UNEP/GRID-Arendal, 2005) and overview over the Water User Association (WUA) Akbarabad (right) (Yakubov 2006)



Plant available water Crop water requirement Soil moisture Ground water Irrigation



 quantification of unproductive water losses
 quantification and comparison of water use efficiency


➤Land use and irrigation recommendations



Assessing water use efficiency

$$VWC = \frac{CWR}{CY}$$

VWC = virtual water content [m³/t] CWR = crop water requirement [m³/ha] CY = crop yield [t/ha]





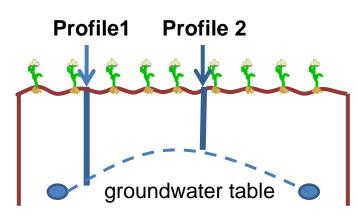
Application of alternative management scenarios

Irrigation management scenarios					
1	2	3			
Current irrigation management	Change in irrigation scheduling & irrigation volume	Change in cropping system			



Results: evaporative losses from

Aroundwater Phreatic evaporation at different depths to groundwater					
Depth to groundwater	2.4 m	1.8 m			
Evaporation from groundwater [m a ⁻¹]	0.14	0.6			



- > Evaporation from groundwater ranges between
 0.14 0.6 m per year.
- > Evaporative losses depend largely on depth to groundwater.



Effect of irrigation management on water use efficiency

Virtual Water Content of cotton in WUA Akbarabad under current irrigation management and with management scenarios (calculated with CROPWAT)

	Current irrigation	Optimised irrigation	Deficit irrigation		
VWC [m³/t]	4932	3069	2386		
Reduction of irrigation		38 %	52 %		
Yield loss		-	~ 7 %		
	Irrigation scheduled according to soil moisture content				



Conclusions

- Currently, poor water use efficiency and high water losses
- Alternative management scenarios show that the volume of irrigation can be reduced without yield losses.
- Introduction of cheap measures may improve water management, e.g.:
- Change of irrigation management (improved scheduling, driven by water demand; prevent rise of groundwater level)
- Introduction of less water demanding crops
- Introduction of incentives for improved water management
- Low budget and continuous monitoring of crop water requirement (e.g. soil moisture measurements)
- Improved education of farmers



















Effects of temperature increase and water limitation on crop production

Effect of climate change scenario on cotton production (calculated with DRAINMOD)

	Current	+2°C	+2°C -5 % water
Crop yield [t/ha]	2.25	2.09	2.07
Number of water stress days	42	52	54